

MyEROAD Fleet Map

EROAD provides GPS tracking for improved visibility across your fleet, this gives you high-resolution, instant, and accurate vehicle tracking. By knowing the location of your vehicles at any given moment, you have peace of mind in knowing where your fleet is located. This provides the ability to optimise routes, manage jobs, and dispatch vehicles, to achieve productivity improvements that help keep customers happy, drivers safe, and business profitable.

Essential information, as you need it

Knowing the location of your vehicles at any given moment provides peace of mind and productivity improvements that help you keep your customers happy, and your business safe and profitable.

EROAD accurate fleet tracking displays vehicle information on digital maps, giving you accurate data you can trust. The ability to see all your vehicles at a glance on the Activity screen in EROAD's web application, Depot, means you don't waste time trying to contact your drivers to identify their location, or manually investigating journeys.

Enhanced visibility simplifies dispatch and job management, improving communication between dispatch and drivers, and helping you meet agreed customer service levels.

The MyEROAD Fleet Map gives you the essential information, as you need it, enabling you to get things done faster.

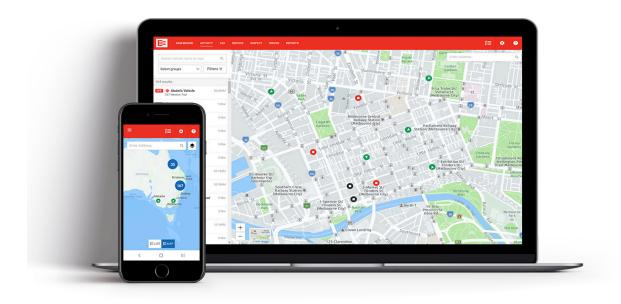
KEY BENEFITS

Optimise visibility Accurate vehicle information provides operational transparency and enhanced control

Improve job management Your customers can be confident your jobs will be completed on schedule and you can verify time on site

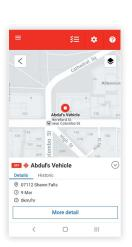
Ensure safety Provide a safe working environment, with the ability to accurately track vehicles and drivers and be aware of potential hazards

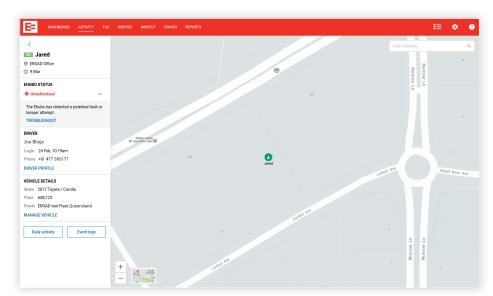
Boost profitability Time is money. You won't waste time trying to track down your drivers, or manually managing vehicles and jobs



KEY FEATURES

- Accurately and easily track your fleet wherever you are - on your mobile, tablet, computer, or a wall display in a call centre
- See a display of up to 10000 vehicles/assets on the map at once
- Provides intelligent clustering, to ensure you can see the level of information that matters to you
- > Easily view vehicle details, the Ehubo status, current speed, drivers name, and drivers contact details
- View the MyEROAD Fleet Map in our web platform, Depot, which displays up-to-date information on the location of your vehicles
- See where your vehicles have been, this includes: journey time, distance and the last location





About EROAD

EROAD develops technology solutions (products and services) that manage vehicle fleets, support regulatory compliance, improve driver safety and reduce the costs associated with driving. EROAD also provides valuable insights and data analytics to universities, government agencies and others who research, trial and evaluate future transport networks. This data enables those who use the roads to influence the design, management and funding of future transport networks.

See www.eroad.com.au, or call 1800 437 623 for more information.